# Q1 What do you like best about this street as a whole?

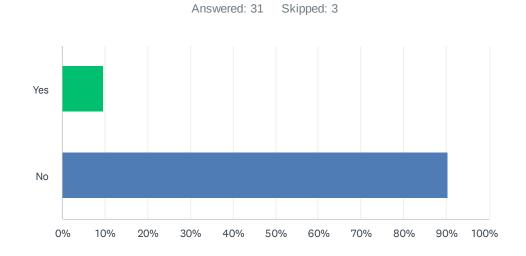
#	RESPONSES	DATE
1	I live on it.	3/28/2020 3:09 PM
2	Access from Ludlow to Covington.	3/24/2020 5:09 PM
3	Proximity to interstate and view of Cincinnati	3/17/2020 11:35 AM
4	Convenience.	2/27/2020 3:06 PM
5	It's connection to Devou Park	2/27/2020 12:38 PM
6	At this point I'd say accessibility.	2/26/2020 11:14 AM
7	Trees	2/24/2020 6:56 PM
8	Good neighbors	2/23/2020 11:46 AM
9	Views	2/20/2020 8:54 PM
10	Location	2/20/2020 5:32 PM
11	I have lived on this street all my life nice homes and for most of the time it is a quiet street.	2/20/2020 4:14 PM
12	view	2/18/2020 9:46 PM
13	N/a	2/18/2020 3:44 PM
14	it is a nice quiet neighborhood.	2/18/2020 2:52 PM
15	I take it to work everyday.	2/18/2020 12:54 PM
16	Living on the street being able to watch traffic go by from our front porch.	2/18/2020 10:15 AM
17	Easy access to I-75 and downtown Covington	2/18/2020 9:34 AM
18	Close to highway and convenience to neighboring cities. Historic homes with seasonal city views.	2/18/2020 9:28 AM
19	The view and my neighbors.	2/18/2020 9:20 AM
20	A shortway from express way	2/17/2020 8:03 PM
21	My neighbors	2/17/2020 6:57 AM
22	the sneak peaks and views of cincinnati skyline	2/16/2020 9:42 PM
23	Mostly retired Seniors. Quiet street and secluded. Neighbors watch out for each other. I feel very safe in my home and lived in same house for 61 years.	2/16/2020 8:29 PM
24	easy access to mainstrasse and downtown covington	2/16/2020 12:29 PM
25	Direct	2/15/2020 9:21 PM
26	The river view in lower highway ave	2/15/2020 5:54 PM
27	It's wide.	2/15/2020 5:47 PM
28	VIEW OF RIVER	2/14/2020 7:14 PM
29	People walk and bike on it	2/14/2020 6:06 PM
30	The neighbors	2/14/2020 4:51 PM
31	residential homey feel	2/14/2020 4:13 PM

# Q2 How do you feel while walking on this street?

#	RESPONSES	DATE
1	Sidewalk only on the south side, dangerous as hell to cross	3/28/2020 3:09 PM
2	Sidewalks are pretty good. Repairs needed in places. Better streetscape would be more inviting.	3/24/2020 5:09 PM
3	Safe in parts, not safe in others	3/17/2020 11:35 AM
4	Unsafe.	2/27/2020 3:06 PM
5	Unsafe	2/27/2020 12:38 PM
6	Not good. It's like playing Frogger if you try to cross the pedestrian crosswalk in front of Hathaway Court. People slam on their brakes and honk at you if you try to cross the street.	2/26/2020 11:14 AM
7	Ok	2/24/2020 6:56 PM
8	Hesitant at times due to fast, heavy traffic	2/23/2020 11:46 AM
9	It's all uphill	2/20/2020 8:54 PM
10	Unsafe	2/20/2020 5:32 PM
11	I feel fast but others don't feel the same.	2/20/2020 4:14 PM
12	NOT SAFE from SPEED of Traffic	2/18/2020 9:46 PM
13	Unsafe	2/18/2020 3:44 PM
14	I feel safe in this part of Covington	2/18/2020 2:52 PM
15	Safe	2/18/2020 12:54 PM
16	Needs a traffic sign by Hathaway Court and Highway Ave	2/18/2020 10:15 AM
17	Not great. It's noisy and drivers are in a hurry.	2/18/2020 9:34 AM
18	Unsafe. Sidewalks are in disrepair and there is trash everywhere. Motorists drive at unsafe speeds east and west. Accident history leaves walking in this area undesired for myself and my family.	2/18/2020 9:28 AM
19	The sidewalk is in disrepair and it is not safe to cross. Even the police do not stop at the crosswalk crossing.	2/18/2020 9:20 AM
20	It's somewhat safe alot of pot holes	2/17/2020 8:03 PM
21	Unsafe	2/17/2020 6:57 AM
22	Good.	2/16/2020 9:42 PM
23	Unsafe due to traffic	2/16/2020 9:20 PM
24	Safe	2/16/2020 8:29 PM
25	generally unsafe. vehicles speed. lack of continuous sidewalk	2/16/2020 12:29 PM
26	I don't walk it	2/15/2020 9:21 PM
27	Uncomfortable	2/15/2020 5:54 PM
28	I ride a bicycle on it. Safe.	2/15/2020 5:47 PM
29	THE GRIMY SIDEWALKS, ALWAYS UNCLEAN, UNEVEN AND LITTERED MAKE IT STRESSFUL. ADDITIONALLY IT FEELS VERY UNSAFE AT PORTIONS	2/14/2020 7:14 PM

30	Many people don't use the sidewalk, sometimes it feels unsafe due to traffic/speeders	2/14/2020 6:06 PM
31	Unsafe and uncomfortable. The sidewalks are narrow and in disrepair, and cars are fast and out of control.	2/14/2020 4:51 PM
32	ok where there are sidewalks	2/14/2020 4:13 PM

## Q3 Would you feel comfortable bicycling on this street?



ANSWER CHOICES	RESPONSES	
Yes	9.68%	3
No	90.32%	28
TOTAL		31

# Q4 List three to five things that you would do to improve this place that could be done right away and that wouldn't cost a lot:

Answered: 33 Skipped: 1

ANSWER CHOICES	RESPONSES	
Improvement 1	100.00%	33
Improvement 2	87.88%	29
Improvement 3	84.85%	28
Improvement 4	42.42%	14
Improvement 5	36.36%	12

#	IMPROVEMENT 1	DATE
1	Build the fence you've had the state money to build	3/28/2020 3:09 PM
2	Bike lane, especially along the River.	3/24/2020 5:09 PM
3	Trim all trees along river	3/17/2020 11:35 AM

4	Speed indicator signs (showing drivers how fast they are going)	2/27/2020 3:06 PM
5	Narrow lanes	2/27/2020 12:38 PM
6	Do something to curb the accidents (speed bumps, traffic lights, etc). Every car I've owned has been hit at least once while parked on Highway Ave over the years. It's terrible.	2/26/2020 11:14 AM
7	Bumps	2/24/2020 6:56 PM
8	Slower speed limits on Highway Ave.	2/23/2020 11:46 AM
9	Benches to sit on while walking or to take in a view	2/20/2020 8:54 PM
10	No large vehicle parking	2/20/2020 5:32 PM
11	Speeding cars and trucks.	2/20/2020 4:14 PM
12	Get the POLICE to write MORE Speeding Tickets	2/18/2020 9:46 PM
13	Sharrows	2/18/2020 3:44 PM
14	Clean up some of the houses.	2/18/2020 2:52 PM
15	Speed bumps	2/18/2020 12:54 PM
16	More speed limit signage	2/18/2020 10:15 AM
17	Speed control	2/18/2020 10:11 AM
18	Rumble Strips near Swain Ct. bend.	2/18/2020 9:34 AM
19	Lower speed limit/traffic monitoring	2/18/2020 9:28 AM
20	Enforce the pedestrian right of way crosswalk	2/18/2020 9:20 AM
21	Pot holes	2/17/2020 8:03 PM
22	Too much traffic	2/17/2020 6:57 AM
23	speed bump the 15MPH curve.	2/16/2020 9:42 PM
24	Enforce speed limits	2/16/2020 9:20 PM
25	Put doggy doo cans on corners of street.	2/16/2020 8:29 PM
26	speed bumps	2/16/2020 12:29 PM
27	Pick up garbage	2/15/2020 9:21 PM
28	More lower speed sighs for the curve going into Covington	2/15/2020 5:54 PM
29	Paint sharrows	2/15/2020 5:47 PM
30	SIDEWALKS - CLEAN LITTER GLASS AND GRAVEL AND GRIT OFF OF SIDEWALKS	2/14/2020 7:14 PM
31	Parking on one side or the other not both	2/14/2020 6:06 PM
32	Separate the parking lane with a line on the road	2/14/2020 4:51 PM
33	access to riverwalk from Highway Road with rubber stoppers	2/14/2020 4:13 PM
#	IMPROVEMENT 2	DATE
1	Tear down the uninhabited houses	3/28/2020 3:09 PM
2	Sidewalk repair	3/24/2020 5:09 PM
3	Take down chain link fence along river	3/17/2020 11:35 AM
4	Flashing yellow lights	2/27/2020 3:06 PM
5	Add bicycle lanes	2/27/2020 12:38 PM
6	Improve the sidewalks. Make this a nice street to walk on. This will be especially important as the Riverfront Commons gets further developed.	2/26/2020 11:14 AM

7	Police	2/24/2020 6:56 PM
8	Stop signs at more intersections	2/23/2020 11:46 AM
9	Flowers or plants	2/20/2020 8:54 PM
10	Pave road	2/20/2020 5:32 PM
11	Need a crosswalk by the the bridge to cross the highway	2/20/2020 4:14 PM
12	MOre traffice monitor/routine drive through	2/18/2020 9:46 PM
13	Crosswalk	2/18/2020 3:44 PM
14	Nice corner planters	2/18/2020 2:52 PM
15	Radar	2/18/2020 12:54 PM
16	Traffic light @ Hathaway Court and Highway Ave	2/18/2020 10:15 AM
17	About 100 feet of "NO PARKING" just east of West Covington Baptist Church. (Road is very narrow at this bend)	2/18/2020 9:34 AM
18	Stop sign at Highway Ave. and Parkway intersection	2/18/2020 9:28 AM
19	Enforce the speed	2/18/2020 9:20 AM
20	Replace sidewalks	2/17/2020 8:03 PM
21	Speed of traffic	2/17/2020 6:57 AM
22	guard rail the 15MPH curve at the retaining wall	2/16/2020 9:42 PM
23	Create parking lanes	2/16/2020 9:20 PM
24	Plant flowers	2/15/2020 9:21 PM
25	Flashing lights in the lower curve	2/15/2020 5:54 PM
26	Share the road signs	2/15/2020 5:47 PM
27	SIDEWALKS - EVEN OUT AREAS THAT ARE 'BUMPS' A	2/14/2020 7:14 PM
28	Lower speed limit	2/14/2020 6:06 PM
29	Paddle signs in crosswalks	2/14/2020 4:51 PM
#	IMPROVEMENT 3	DATE
1	Put more garbage cans so people can toss their McDonalds trash	3/28/2020 3:09 PM
2	Streetscape beautification	3/24/2020 5:09 PM
3	Clear homeless camps along river	3/17/2020 11:35 AM
4	Stop signs at the sharp turn in Highway 8 going toward Ludlow	2/27/2020 3:06 PM
5	Reduce speed limit	2/27/2020 12:38 PM
6	Add the small 'stop for pedestrian' signs at pedestrian crossings (like you see in Bellevue, KY). People completely ignore pedestrian signs and the flashing yellow lights in front of Hathaway Court.	2/26/2020 11:14 AM
7	More stops	2/24/2020 6:56 PM
8	Possibility of installing speed bumps on Highway Ave.	2/23/2020 11:46 AM
9	Speed	2/20/2020 5:32 PM
10	Fit the steps on both sides.one side is already blocked off.	2/20/2020 4:14 PM
11	Clean up the trash on the street	2/18/2020 9:46 PM
12	Flashing Lights	2/18/2020 3:44 PM
13	tidy up the underpass	2/18/2020 2:52 PM

14	More speed limit signs.	2/18/2020 12:54 PM
15	A posted electronic watch your speed sign	2/18/2020 10:15 AM
16	A STOP sign at Western Ave	2/18/2020 9:34 AM
17	Improve sidewalks	2/18/2020 9:28 AM
18	Add additional flashing lights	2/18/2020 9:20 AM
19	Replace street	2/17/2020 8:03 PM
20	Distracted drivers	2/17/2020 6:57 AM
21	stop signs could be added to the curve to force the issue	2/16/2020 9:42 PM
22	Put reflectors at edge of parking lanes	2/16/2020 9:20 PM
23	Clean sidewalks	2/15/2020 9:21 PM
24	Widen the curve in the 1200 of highway	2/15/2020 5:54 PM
25	Sweep the parking areas and gutters	2/15/2020 5:47 PM
26	ROAD - SLOW TRAFFIC AT BEND NEAR SWAIN	2/14/2020 7:14 PM
27	continuous sidewalks	2/14/2020 6:06 PM
28	Trees planted	2/14/2020 4:51 PM
#	IMPROVEMENT 4	DATE
1	Crosswalks in more places	3/17/2020 11:35 AM
2	Add a crosswalk or stop sign at the riverfront commons trailhead	2/27/2020 12:38 PM
3	More police monitoring speed	2/23/2020 11:46 AM
4	Put a caution light under the bridge	2/20/2020 4:14 PM
5	Get the nomads living on the river OUT	2/18/2020 9:46 PM
6	More police presence	2/18/2020 10:15 AM
7	Beautification (trees, landscaping, etc.)	2/18/2020 9:28 AM
8	Repair sidewalk	2/18/2020 9:20 AM
9	should all else fail.	2/16/2020 9:42 PM
10	Police patrolling speed	2/16/2020 9:20 PM
11	25 mph speed limit	2/15/2020 5:47 PM
12	ROAD - ACCESS THE RIVER TRAIL SAFELY	2/14/2020 7:14 PM
13	flashing crosswalks/speed bumps/traffic light	2/14/2020 6:06 PM
14	Clear brush by Botany Hills sign and underpasses	2/14/2020 4:51 PM
#	IMPROVEMENT 5	DATE
1	Maintain this lower speed limit	3/17/2020 11:35 AM
2	Increase police patrol	2/27/2020 12:38 PM
3	Put a stop sign up by Reed st	2/20/2020 4:14 PM
4	WE ARE NOT the city of Covingtons trash can	2/18/2020 9:46 PM
5	Speed bumps by Hathaway Court & Highway Ave	2/18/2020 10:15 AM
6	Business development	2/18/2020 9:28 AM
7	Finish sidewalk on river side of Highway Ave	2/18/2020 9:20 AM

8	provide a street light at the flood gate. its scary at night.	2/16/2020 9:42 PM
9	Ice cream shop,	2/15/2020 5:47 PM
10	BIKES - MAKE SAFE TRAVEL TO BIKE PATH	2/14/2020 7:14 PM
11	dedicated bike lane	2/14/2020 6:06 PM
12	Enforcement of speed	2/14/2020 4:51 PM

# Q5 What changes to this place would you make in the long term that would have the biggest impact?

#	RESPONSES	DATE
1	Tear down the chain link, it looks like a prison camp	3/28/2020 3:09 PM
2	Ensure Riverfront Commons is completed.	3/24/2020 5:09 PM
3	Bike path only on river's edge (currently guardrail and chain link)	3/17/2020 11:35 AM
4	Reduce speed limit	2/27/2020 3:06 PM
5	Add protected bicycle infrastructure, 'may use full lane' signs, reduce speed limit, add speed tables with crosswalks, add stop signs	2/27/2020 12:38 PM
6	I think economic development is important to West Covington. Making this a area an attractive area to live will bring further investment into the area.	2/26/2020 11:14 AM
7	Safer and more bike friendly	2/24/2020 6:56 PM
8	More traffic signals	2/23/2020 11:46 AM
9	Guard rails around the big curves	2/20/2020 8:54 PM
10	The parking	2/20/2020 5:32 PM
11	Safety	2/20/2020 4:14 PM
12	Safe side walk completed all the way to the level entrance	2/18/2020 9:46 PM
13	Bike Lane	2/18/2020 3:44 PM
14	need to slow traffic down. it is crazy how fast some folks drive on Route 8	2/18/2020 2:52 PM
15	Crosswalks.	2/18/2020 12:54 PM
16	Electronic traffic lights at Hathaway Court & Highway Ave	2/18/2020 10:15 AM
17	Improve sidewalks and Crosswalks.	2/18/2020 9:34 AM
18	Speed reduction/traffic control	2/18/2020 9:28 AM
19	Ability to safely cross the street (near railroad trestle and at current crosswalk crossing)	2/18/2020 9:20 AM
20	I don't know	2/17/2020 8:03 PM
21	Unsure	2/17/2020 6:57 AM
22	bike lanes. there are a lot of cyclist on this road with no lane of their own.	2/16/2020 9:42 PM
23	continuous sidewalk. safe crosswalk.	2/16/2020 12:29 PM
24	Clear sidewalks	2/15/2020 9:21 PM
25	Places tree's every five feet going up n down on both sidewalks in the 1200 block of highway ave	2/15/2020 5:54 PM

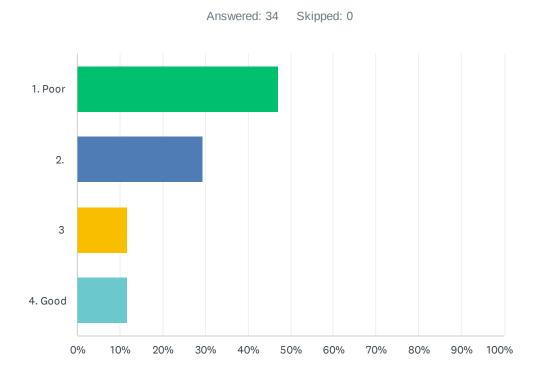
26	Ownership not rentals.	2/15/2020 5:47 PM
27	BEAUTIFUL BIKE TRAIL CONNECTING TO ENTIRE TRAIL SYSTEM WITH CLEAR DIRECTIONS FOR THE RIDER ONCE YOU ARE OFF OF TRAIL	2/14/2020 7:14 PM
28	Widen the road	2/14/2020 6:06 PM
29	New larger sidewalks, better public transit stops, business improvements/new businesses, get rid of/clean up abandoned buildings	2/14/2020 4:51 PM

# Q6 What local partnerships or local talent can you identify that could help implement some of your proposed improvements? Please be as specific as possible.

#	RESPONSES	DATE
1	Southbank, local elected officials, state transportation cabinet, federal grants, non-profits, volunteers	3/24/2020 5:09 PM
2	None	3/17/2020 11:35 AM
3	Ride the COV, Cincinnati cycling club, ride newport, tristate trails	2/27/2020 12:38 PM
4	I don't have an answer for this	2/26/2020 11:14 AM
5	I don't know	2/24/2020 6:56 PM
6	Not sure	2/20/2020 8:54 PM
7	The city	2/20/2020 5:32 PM
8	Every thing that I put down would be city of Covington to do.	2/20/2020 4:14 PM
9	Dont know	2/18/2020 9:46 PM
10	City of Covington, KYTC	2/18/2020 3:44 PM
11	I think the neighborhood group could do more clean ups. I have lived in that area for 7 years and have never been approached or given information about Botony Hills neighborhood group.	2/18/2020 2:52 PM
12	Ky State and Kenton County	2/18/2020 10:15 AM
13	Not aware of any.	2/18/2020 9:34 AM
14	ArtWorks, YouthBuild of Northern Kentucky, Habitat for Humanity, Center for Great Neighborhoods, NKU Agriculture Department (for beautification)	2/18/2020 9:28 AM
15	Law enforcement	2/18/2020 9:20 AM
16	State dept transportation	2/17/2020 8:03 PM
17	Police	2/17/2020 6:57 AM
18	State dept. Speed bumps and stop signs	2/16/2020 9:42 PM
19	City of Covington funds	2/16/2020 9:20 PM
20	I don't know	2/15/2020 9:21 PM
21	Keton county n Covington ky work together in fixing problems	2/15/2020 5:54 PM
22	Banks	2/15/2020 5:47 PM
23	IF THERE WAS A STREET SWEEPING MACHINE, I BELIEVE RESIDENTS WOULD VOLUNTEER TO CLEAN PORTIONS	2/14/2020 7:14 PM

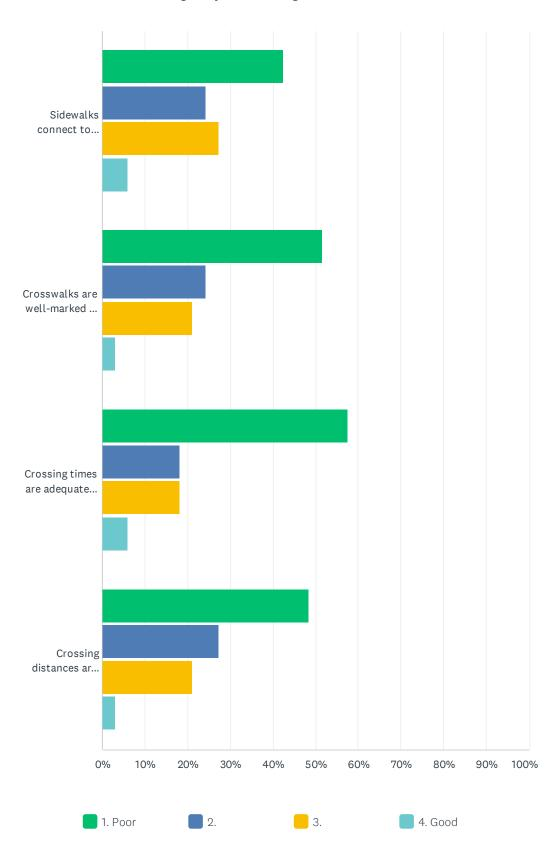
24	Remove vacant/blighted properties, flower planting/landscaping by the community	2/14/2020 6:06 PM
25	ArtWorks for mural around flood wall, under underpass. YouthBuild of NKY does clean up of brush, etc. monthly.	2/14/2020 4:51 PM

## Q7 Pedestrians can easily walk to and through the area.



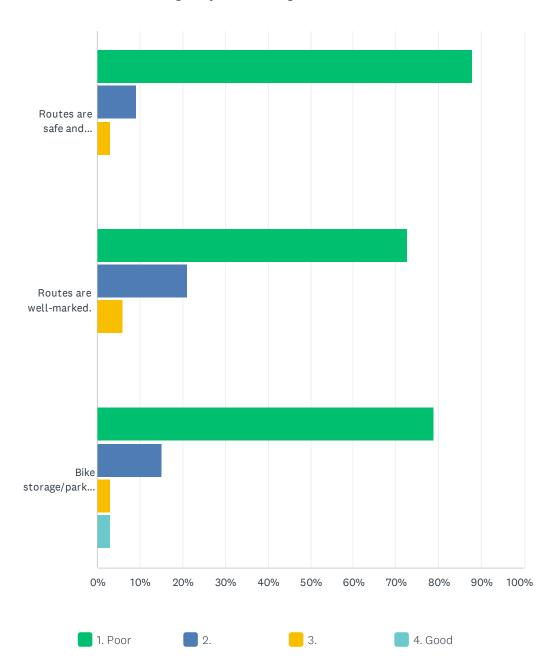
ANSWER CHOICES	RESPONSES	
1. Poor	47.06%	16
2.	29.41%	10
3	11.76%	4
4. Good	11.76%	4
TOTAL		34

# Q8 Pedestrian access is safe and convenient.



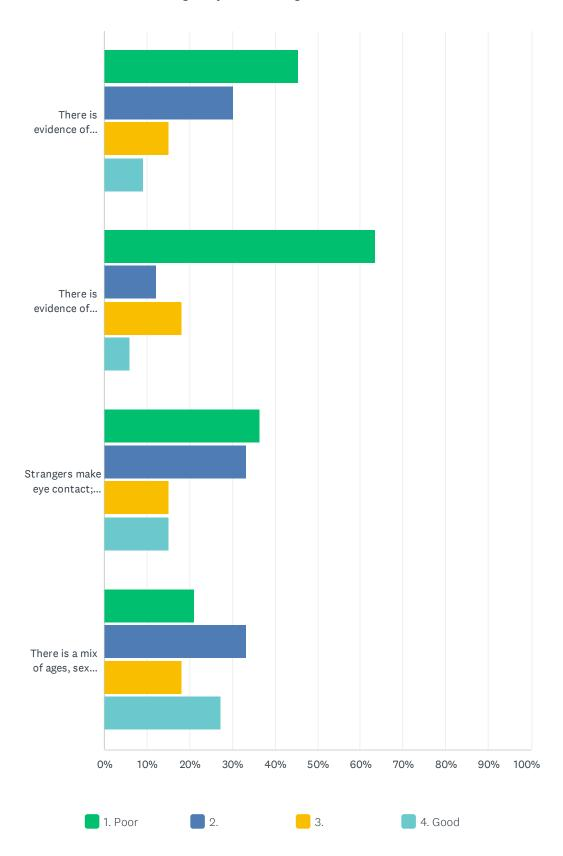
	1. POOR	2.	3.	4. GOOD	TOTAL	WEIGHTED AVERAGE
Sidewalks connect to adjacent areas and are continuous.	42.42% 14	24.24% 8	27.27% 9	6.06% 2	33	1.97
Crosswalks are well-marked and lighted.	51.52% 17	24.24% 8	21.21% 7	3.03%	33	1.76
Crossing times are adequate. (signal has countdown timer)	57.58% 19	18.18% 6	18.18% 6	6.06%	33	1.73
Crossing distances are minimal. (narrow streets or curb extensions)	48.48% 16	27.27% 9	21.21% 7	3.03%	33	1.79

# Q9 Bicycling is easy.



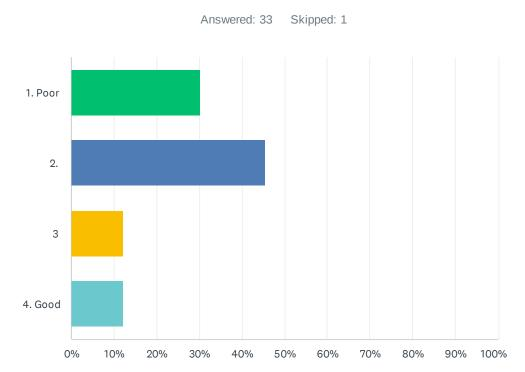
	1. POOR	2.	3.	4. GOOD	TOTAL	WEIGHTED AVERAGE
Routes are safe and convenient. (has separated bike lane or shoulder)	87.88% 29	9.09% 3	3.03% 1	0.00%	33	1.15
Routes are well-marked.	72.73% 24	21.21% 7	6.06%	0.00%	33	1.33
Bike storage/parking is adequate.	78.79% 26	15.15% 5	3.03%	3.03%	33	1.30

# Q10 SOCIABILITY



	1. POOR	2.	3.	4. GOOD	TOTAL	WEIGHTED AVERAGE
There is evidence of volunteerism and stewardship of the place.	45.45% 15	30.30% 10	15.15% 5	9.09% 3	33	1.88
There is evidence of informal gatherings and people in groups.	63.64% 21	12.12% 4	18.18% 6	6.06%	33	1.67
Strangers make eye contact; people smile and display affection.	36.36% 12	33.33% 11	15.15% 5	15.15% 5	33	2.09
There is a mix of ages, sexes and ethnic groups that generally reflects the community at large.	21.21% 7	33.33% 11	18.18% 6	27.27% 9	33	2.52

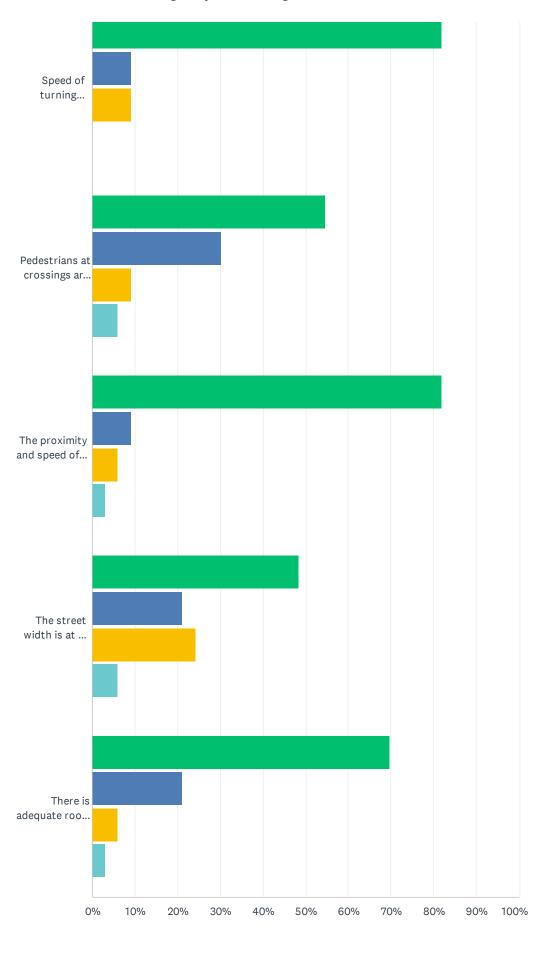
# Q11 The street/area projects a positive image.



ANSWER CHOICES	RESPONSES	
1. Poor	30.30%	10
2.	45.45%	15
3	12.12%	4
4. Good	12.12%	4
TOTAL		33

# Q12 Driver Behavior:





3.

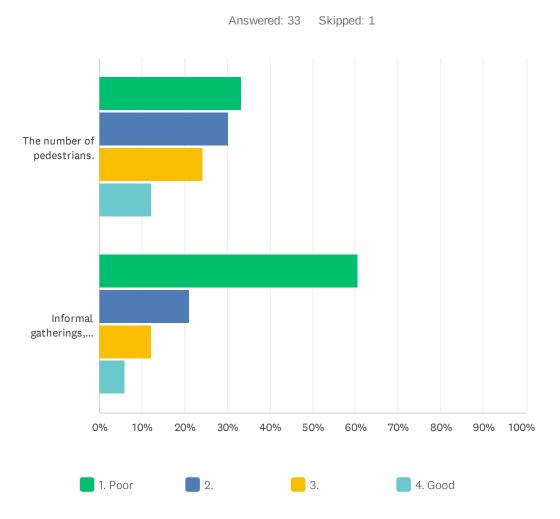
4. Good

1. Poor

2.

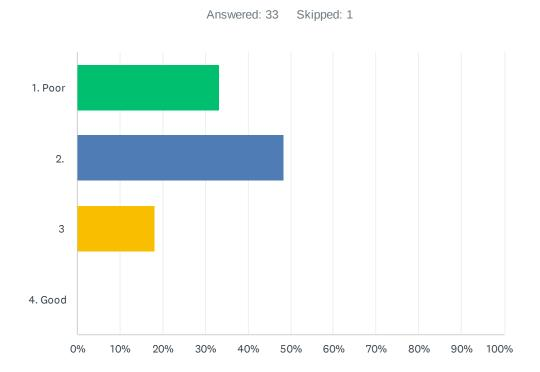
	1. POOR	2.	3.	4. GOOD	TOTAL	WEIGHTED AVERAGE
Speed of turning vehicles at corners feels safe.	81.82% 27	9.09%	9.09% 3	0.00%	33	1.27
Pedestrians at crossings are easily visible to cars and buses.	54.55% 18	30.30% 10	9.09%	6.06%	33	1.67
The proximity and speed of vehicles are not intimidating.	81.82% 27	9.09%	6.06%	3.03%	33	1.30
The street width is at a human scale. (includes curb extensions, refuge islands, etc.)	48.48% 16	21.21% 7	24.24% 8	6.06%	33	1.88
There is adequate room for bicyclists.	69.70% 23	21.21% 7	6.06%	3.03%	33	1.42

# Q13 Sidewalks are wide enough for:



	1. POOR	2.	3.	4. GOOD	TOTAL	WEIGHTED AVERAGE
The number of pedestrians.	33.33% 11	30.30% 10	24.24% 8	12.12% 4	33	2.15
Informal gatherings, window shopping, and sitting.	60.61% 20	21.21% 7	12.12% 4	6.06%	33	1.64

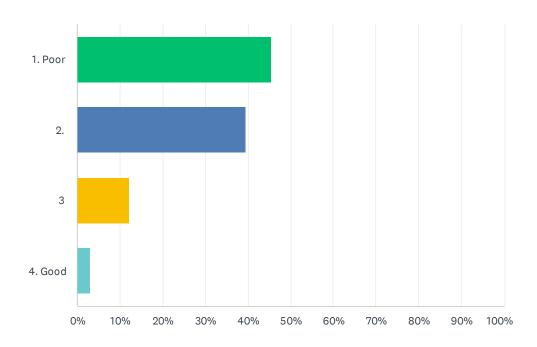
# Q14 The area is neat, clean and in a state of good repair.



ANSWER CHOICES	RESPONSES	
1. Poor	33.33%	11
2.	48.48%	16
3	18.18%	6
4. Good	0.00%	0
TOTAL		33

## Q15 It is well-lit and feels safe.

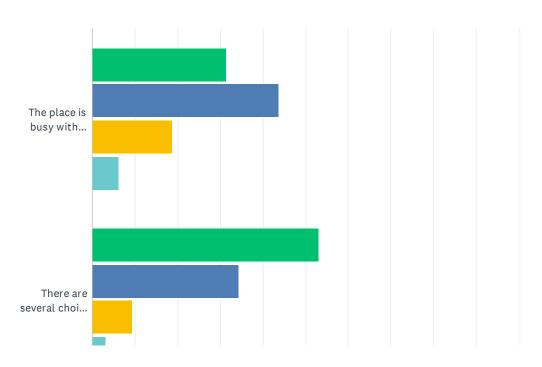
Highway Ave Covington, KY Street Audit

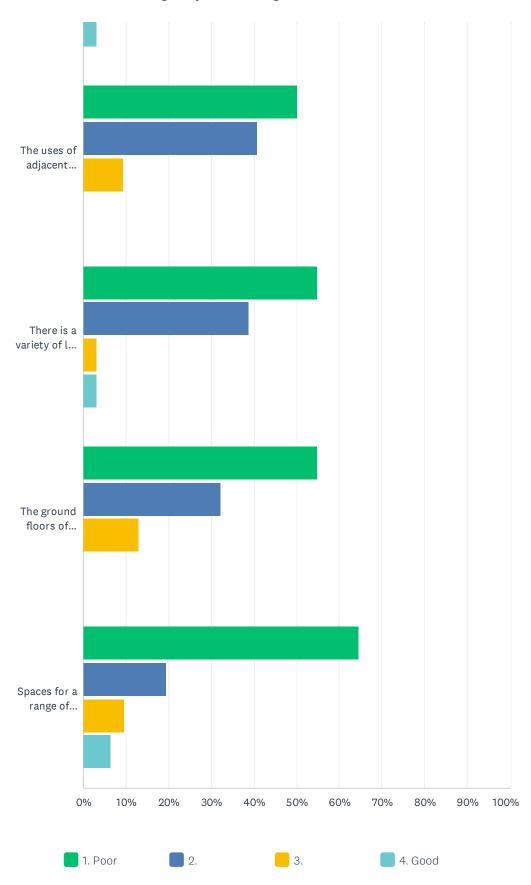


ANSWER CHOICES	RESPONSES	
1. Poor	45.45%	15
2.	39.39%	13
3	12.12%	4
4. Good	3.03%	1
TOTAL		33

# Q16 USES & ACTIVITIES

Answered: 32 Skipped: 2





	1. POOR	2.	3.	4. GOOD	TOTAL	WEIGHTED AVERAGE
The place is busy with people.	31.25% 10	43.75% 14	18.75% 6	6.25% 2	32	2.00
There are several choices of things to do.	53.13% 17	34.38% 11	9.38%	3.13%	32	1.63
The uses of adjacent buildings/spaces are easily visible and inviting for pedestrians.	50.00% 16	40.63% 13	9.38%	0.00%	32	1.59
There is a variety of land uses and activities on the street.	54.84% 17	38.71% 12	3.23%	3.23%	31	1.55
The ground floors of adjacent buildings are active and welcoming.	54.84% 17	32.26% 10	12.90% 4	0.00%	31	1.58
Spaces for a range of activities are provided, including: shopping, dining, playing/recreation, resting/relaxation and community events.	64.52% 20	19.35% 6	9.68%	6.45%	31	1.58

# Q17 Your Contact Information

ANSWER CHOICES	RESPONSES	
Name	95.65%	22
Company	26.09%	6
Address	95.65%	22
Address 2	8.70%	2
City/Town	95.65%	22
State/Province	95.65%	22
ZIP/Postal Code	91.30%	21
Country	78.26%	18
Email Address	82.61%	19
Phone Number	69.57%	16